













Situated perfectly

With a central location and excellent road, rail and air links, Maxim Park can effortlessly serve one of the largest catchment areas in Scotland. This document provides a greater understanding of the park and reveals why Maxim is such an attractive location for occupiers.

The park benefits from excellent car and public transport links. There are over 160 buses visiting Maxim every day; with services connecting the park to Glasgow, Edinburgh and the surrounding commuter towns.

Maxim also benefits from 7 railway stations within 5 miles, providing direct links with Glasgow, Edinburgh, Newcastle and London.

Maxim is at the core of one of Scotland's largest recruitment catchments with over 30% of the national population within easy reach. The Maxim catchment covers a significant area of Glasgow and in turn offers an attractive commute and shorter journey times for employees and visitors.

The park benefits from a fantastic range of retail and leisure amenities for staff, to help sustain the all important work/ life balance. The on-site facilities include a children's nursery, a bistro and coffee shop, a hotel and restaurant, a deli sandwich shop, a putting green, a hair salon, fitness and wellbeing classes.

Maxim's on-site management team is on hand to provide staff and visitors with support and advice in relation to traveling to and from the park.






Accessing Scotland

Maxim Park is situated next to Scotland's M8 motorway and is also easily accessible by the M73 and M74 motorways. This positions Maxim between Scotland's two largest cities; Glasgow and Edinburgh. Since the recent M8/M73/M74 upgrade, Maxim employees reported on average a 28% reduction in commute time to the Park.







assow Bus StnAIR citylink | Edinburgh Airport YTI3 YUF 1111111111 citylink 900 First 6 **citylink**air

Public transport

Bus

Over 160 buses visit Maxim Park every day. 202 and 242 First bus services run every 20-30 minutes during peak times between Maxim and the local railway station hubs of Motherwell and Airdrie. The bus service also links up the surrounding communities with stops at Coatbridge, Whifflet, Holytown and Wishaw.

weekly, 4 weekly and 10 weekly discount tickets. The service also accepts Zonecards, providing tenants with an easy and cost effective way of traveling.

In addition, both the Citylink 900 and Citylink AIR bus services run every half hour, 7 days a week from Maxim to Glasgow City Centre, Edinburgh Airport and Edinburgh City Centre. Glasgow City Centre is accessible within 20 minutes, Edinburgh Airport 35 minutes and Edinburgh City Centre is reachable in under one hour. Maxim card

which runs every 10 minutes, offering an attractive interchange flights serve both Glasgow and Edinburgh Airport.



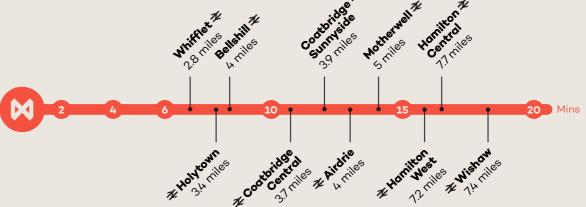


Train

There are 7 railway stations within 5 miles of Maxim Park. There are direct links to Glasgow and Edinburgh from Motherwell, Airdrie, Coatbridge, Hamilton, Bellshill and Holytown train stations. There are also direct trains to London and Newcastle from Motherwell station.

Distance from Maxim to the surrounding railway stations 🔻





The below sample railway journeys are served by buses connecting to Maxim which run every 20-30 minutes at peak times.

Train service	Trains per hour	Average journey time	Operating times
Glasgow-Motherwell	5	28 mins	05:50-23:50
Edinburgh—Motherwell	2	50 mins	06:24-23:13
Glasgow Queen St—Airdrie/Coatbridge Sunnyside	6	25 mins	05:47-00:23
Edinburgh—Airdrie	3	44 mins	06:07—23:30
Glasgow—Whifflet	4	29 mins	06:27—23:28
Glasgow—Wishaw	3	30 mins	06:52—23:20
Glasgow—Cumbernauld	4	36 mins	05:28—23:52
Cumbernauld—Whifflet	1	11 mins	06:12—22:32
Livingston North—Airdrie	3	20 mins	06:28-23:43
Livingston South—Holytown	1	34 mins	06:23-23:26
Train service	Trains per day	Average journey time	Operating times
Newcastle-Motherwell	8	2hrs 15 mins	07:35—19:35
London Euston—Motherwell	6	4hrs 20 mins	10:30—23:50

Sustainable travel

Bike

Maxim Park benefits from close proximity to a number of local cycle and walking routes as well as having bike parking, showers and changing facilities available at each building situated within the park.

The surrounding towns of Holytown, Bellshill, Motherwell, Whifflet, Coatbridge, Airdrie and Kirkwood are all within a 5 mile commute.

The recent motorway project delivered 16km of new and improved cycle bridges and paths ensuring Maxim is connected to the local workforce.

Maxim works closely with Bike for Good and North Lanarkshire Council to promote cycling at the park. Both organisations host cycling events and provide Maxim staff with Cycle Scotland and walking route maps.

Maxim has introduced a bike hire scheme so that staff can try cycling to work. Maxim also provide staff with necessary cycling safety equipment.







Maxim/Eurocentral car share

Not only does car sharing help protect the environment, it can also save you a lot of money. The average commuter who car shares saves over £900 a year.

maxim.liftshare.com is available to Maxim and Eurocentral employees. The scheme is completely free to use for all members of staff.

Electric vehicle charging points

Maxim has 4 state-of-the-art vehicle car charging points to include two triple outlet rapid chargers and two dual outlet fast chargers. Staff and visitors are able to charge their electric vehicle in around 30 minutes.










Maxim amenities





Maxim I Ditched the Desk and Walked the Walk

Maxim has its very own Events Manager when encourages staff to get involved in various park activities including summer BBQs, live music gigs, sports days and charity events. The park also benefits from regular









As well as our fantastic on-site amenities at Maxim, the park is only a short commute away from a great variety of facilities and services. Some examples are listed here:





Glasgow Fort

The Fort is one of Scotland's top shopping destinations. There is a vast selection of some of the UK's top retail brands including Zara, Next, M&S and more. There are also numerous places to eat and drink, as well as a cinema to catch up on all the latest Hollywood blockbusters.





There is a fantastic array of designer shops, stylish bars, restaurants and bistros in the city centre. There are also major cultural attractions available including the Gallery of Modern Art, the Royal Concert Hall and the Theatre Royal. The City Centre is also home to the tallest cinema in the world!



DOECIN



Chatelherault Country Park

This 5 star visitor attraction offers breath taking views across the central belt, Ben Lomond and the Campsie Hills. The park also has 500 acres of woodland and countryside and features over 10 miles of routed pathways and nature trails. Chatelherault is also home to the stunning Cazdow Castle, a museum, an outdoor adventure playground, picnic facilities and a café.





Strathclyde Country Park

The park is one of the most popular attractions in the central belt of Scotland, which is no surprise given it's beautiful surroundings and fantastic leisure amenities. Some of the facilities at the park include a theme park, a bowling alley, a gym, bike hire, outdoor water sports and numerous outdoor adventure playgrounds and picnic areas.





Edinburgh city centre

The city of Edinburgh is steeped in history and cultural brilliance. Some of the sites include: Edinburgh Castle, the Scottish National Gallery, and the Scott Monument. Edinburgh is also home to luxury stores and beautiful boutiques as well as limitless bars and restaurants.






Hamilton Palace Grounds

Situated just off the M74 motorway, Hamilton Palace Grounds is home to a top of the range Virgin Active gym complete with indoor and outdoor football pitches and tennis courts. In addition, only a few minutes' walk away you will find a cinema, a variety of retail stores, major supermarkets and a wide selection of restaurants and bars.



Workforce



young profile, with a large proportion of the are 153,000 students from 12 Universities Edinburgh with 40,000 graduates every year.

per year going through courses.



Maxim Park has one of the UK's largest recruitment catchments with over 3.4 million people accessible within a 60 minute commute (over 1.3 million of which are of working age).











The total population within a 15, 30 and 60 minute catchment of Maxim V

Population by age	Within 15 mins	% for area	Within 30 mins	% for area	Within 60 mins	% for area
0-4	25,910	6%	102,057	6%	193,059	6%
5-14	49,197	11%	190,995	11%	361,200	11%
15-24	59,625	13%	235,310	13%	447,050	13%
25-34	62,683	14%	252,056	14%	474,455	14%
35-44	59,097	13%	236,152	13%	448,122	13%
45-54	69,156	15%	268,156	15%	515,831	15%
55-64	55,359	12%	211,395	12%	414,246	12%
65+	74,116	16%	289,799	16%	581,718	17%
Total	455,143		1,785,920		3,435,681	



Working from 29 example postcodes:



Travelling by car •

23 of the 29

example postcodes were within a



14

of those were within a



the shortest drive time was 9 minutes.

South Lanarkshire College - East Kilbride

35 mins

Lidl - Motherwell 9 mins

Travelling by public transport

16 of the 29

example postcodes journey times were within



were within



were

within





24 of the 29

example postcodes were within a

1 hr cycle radius

of those were within a

30 min radius

The shortest ride time was 16 minutes.

Holytown **Train Station**

16 mins

Transport advice and information on Maxim staff discounts on public transport services

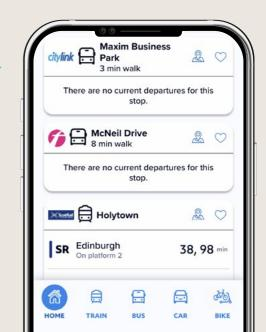
saving up to £13.30 per 10 journey ticket

available from the Maxim Management Office

Live travel updates on our new app



Scan to download app



Travel information – by location/post code

	Location	Example post code	Distance	Drive time	Via	PT time	1st leg □ →	2nd leg	3rd leg ▼	4th leg	Cycle time
East Kilbride	EK Train Station	G74 1AR	12 miles	25 mins	A725	1h 3m	BUS 201 (Petersburn) East Kilbride Train Station – Motherwell Train Station	BUS 242 (Eurocentral) Motherwell Train Station – Maxim Park			1h 5m
	South Lanarkshire College	G75 ONE	16.4 miles	35 mins	E Kilbride Expy/A725	1h 42m	BUS 18 (Glasgow) Telford Road - Queen Street	BUS 240 (Glasgow) Queen Street - Buchanan Bus Station	BUS 900 (Edinburgh) Buchanan Bus Station – Maxim		1h 6m
	University Hospital Hairmyres	G75 8RG	15.5 miles	32 mins	Glasgow and Edinburgh Rd /A8	1h 41m	BUS 201 (Petersburn) Hospital Entrance - Motherwell Train Station	BUS 242 (Eurocentral) Motherwell Train Station – Maxim Park			1h 18m
Blantyre	Train Station	G72 9BB	7.7 miles	20 mins	A725	54 m	TRAIN (Motherwell) Blantyre - Motherwell Train Station	BUS 242 (Eurocentral) Motherwell Train Station – Maxim Park			49m
	International Ave	G72 OBN	12.6 miles	18 mins	M8	1h 22m	BUS (Petersburn) Russel Street - Motherwell Train Station	BUS 242 (Eurocentral) Motherwell Train Station – Maxim Park			51m
	South Lanarkshire Crem	G72 OTL	8.5 miles	18 mins	A725	1h 32m	BUS (Hamilton) Park Crescent - Hamilton Bus Station	BUS 266 (Dykehead) Hamilton Bus Station – Oakfield Drive	BUS 242 (Eurocentral) Oakfield Drive - Maxim Park		52m
West Craigs	Со-ор	G72 ODE	8.5 miles	20 mins	A725	1h 27m	BUS 226 (Fairhill) Branholm Brae - Palace Ground Road	BUS 41 (Lanark) Palace Grounds Road – Oakfield Drive	BUS 242 (Eurocentral) Oakfield Drive - Maxim Park		51m
Little E Earnock	St Marks Primary School	ML3 8XF	9.6 miles	32 mins	Bellshill Bypass/A725	1h 11m	BUS 227 (Whitehall) Linnhe Avenue – Park Road	BUS 201 (Petersburn) Park Road - Motherwell Train Station	BUS 242 (Eurocentral) Motherwell Train Station – Maxim Park		55m
Fairhill	Stone Hall Avenue	ML3 8PB	9.5 miles	24 mins	A725	1h 9m	BUS 227 (Whitehall) Stone Hall Avenue – Park Road	BUS 201 (Petersburn) Park Road – Motherwell Train Station	BUS 242 (Eurocentral) Motherwell Train Station – Maxim Park		52m
Strathaven	Aldi	ML10 6AW	18.7 miles	28 mins	M74	1h 55m	BUS 227 (Whitehall) Park Road - Wellbrae	BUS 256 (Hamilton) Wellbraw - Hamilton Bus Station	BUS X74 (Glasgow) Hamilton Bus Station – Buchanan Bus Station	BUS 900 (Edinburgh) Buchanan Bus Station – Maxim Park	1h 21m
	Strathaven Park	ML10 6LZ	15.3 miles	28 mins	A723	1h 34m	BUS 13 (Hamilton) Commercial Road – Hamilton Bus Station	BUS 256 (Hamilton) Wellbraw - Hamilton Bus Station	BUS 266 (Dykehead) Hamilton Bus Station – Oakfield Drive	BUS 242 (Eurocentral) Oakfield Drive – Maxim Park	1h 21m
Motherwell	Train Station	ML1 1BL	4.8 miles	11 mins	A723	26m	BUS 242 (Eurocentral) Motherwell Train Station – Maxim Park				28m
	Holytown Train Station	ML1 4LL	3.6 miles	10 mins	A723	21m	BUS 242 (Eurocentral) St Johns Bosco Church - Maxim Park				16m
	Lidl	ML1 4JN	3.4 miles	9 mins	A723 / A8	23m	BUS 242 (Eurocentral) St Johns Bosco Church - Maxim Park				16m
Wishaw	Sport Centre	ML2 OHQ	6.7 miles	16 mins	A723	54m	BUS 242 (Eurocentral) Wishaw General Hospital – Maxim Park				36m
	Craigneuk	ML1 2TZ	4.7 miles	11 mins	A723	58m	BUS 242 (Eurocentral) Vesuvius Drivel - Maxim Park				26m
	Train Station	ML2 OEX	8.6 miles	20 mins	A73	43m	TRAIN (Garscadden) Wishaw - Holytown Train Station	BUS 242 (Eurocentral) Quarry Street - Maxim Park			37m
Bellshill	Train Station	ML4 1AG	4 miles	10 mins	North Rd and Glasgow and Edinburgh Rd/A8	48m	BUS 5 (Motherwell) Neilson Street - St John's Bosco Church	BUS 242 (Eurocentral) St Johns Bosco Church – Maxim Park			27m
	Double Tree by Hilton Glasgow	ML4 JCT	3.5 miles	12 mins	A775	36m	BUS 236 (Harthill) Bellshill DSS - War Memorial	BUS 242 (Eurocentral) War Memorial – Maxim Park			18m
	Shopping Centre	ML4 1RE	3.9 miles	11 mins	North Rd and Glasgow and Edinburgh Rd/A8	36m	BUS 5 (Motherwell) John Street - St John's Bosco Church	BUS 242 (Eurocentral) St Johns Bosco Church – Maxim Park			22m
Coatbridge	Coatbridge Sunnyside	ML5 3HR	3.9 miles	11 mins	Glasgow and Edinburgh Rd /A8	43m	TRAIN (Edinburgh) Coatbridge Sunnyside – Airdrie	BUS 202 (Eurocentral) Callon Street - Maxim Park			25m
	Blairhill	ML5 2EW	4.4 miles	12 mins	Townhead Rd and Glasgow and Edinburgh Rd/A8	54m	BUS 201 (Petersburn) Leisure Centre - Bank Street	BUS 202 (Eurocentral) Bank Street - Maxim Park			28m
	Kirkwood	ML5 5RS	3.8 miles	12 mins	Kirkshaws Rd and Glasgow and Edinburgh Rd/A8	1h 7m	TRAIN (Motherwell) Kirkwood - Motherwell Station	BUS 242 (Eurocentral) Motherwell Train Station – Maxim Park			20m
Uddingston	Train Station	G71 7BS	6.4 miles	13 mins	New Edinburgh Rd/A721	49m	TRAIN (Lanark) Uddingston - Motherwell Station	BUS 242 (Eurocentral) Motherwell Train Station – Maxim Park			42m
	Premier Inn Glasgow East	G71 7SA	7 miles	14 mins	M8	1h 9m	BUS 240 (Glasgow) Bailleston - Buchanan Bus Station	BUS 900 (Edinburgh) Buchanan Bus Station – Maxim Park			49m
	View Park Gardens	G71 6NF	4.07 miles	12 mins	New Edinburgh Rd/A721	1h 8m	BUS 240 (Glasgow) St Columbas Primary School – Milton Street	BUS 242 (Eurocentral) Motherwell Train Station – Maxim Park			34m
Airdrie	Train Station	ML6 6BN	4.2 miles	10 mins	B802	18m	BUS 202 (Eurocentral) Callon Street - Maxim Park				24m
	Drumgelloch	ML6 8FY	4.3 miles	13 mins	A73 and A8	33m	BUS 47 (Airdrie) Brownsburn Road – Bank Street	BUS 202 (Eurocentral) Bank Street – Maxim Park			20m
	Excelsior Stadium	ML6 8QZ	4.4 miles	14 mins	B802	40m	BUS 47 (Airdrie) St Edwards Church - Bank Street	BUS 202 (Eurocentral) Bank Street - Maxim Park			20m



Maxim Management Suite Maxim 3, Parklands Avenue, Eurocentral, ML1 4WQ

01698 732 233 enquiries@maximpark.co.uk











